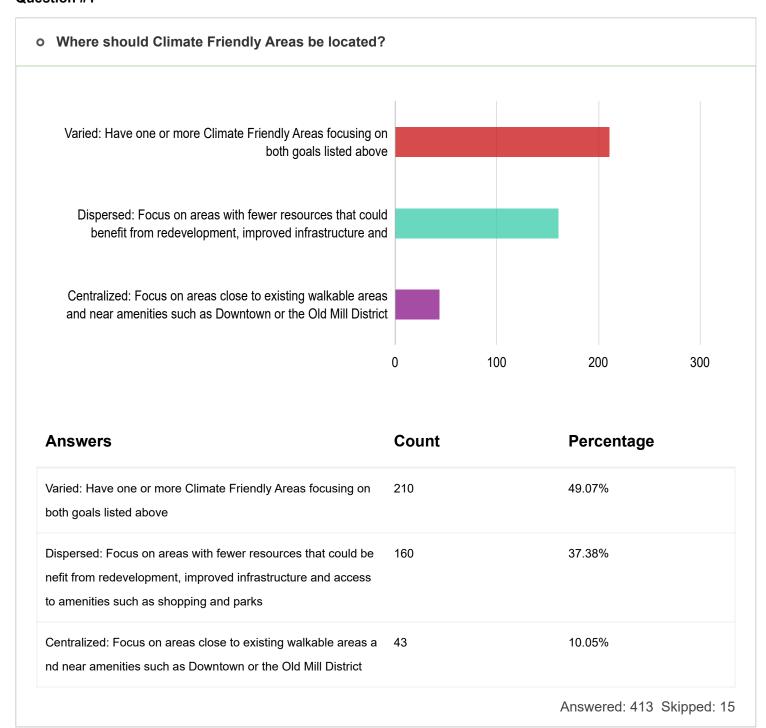
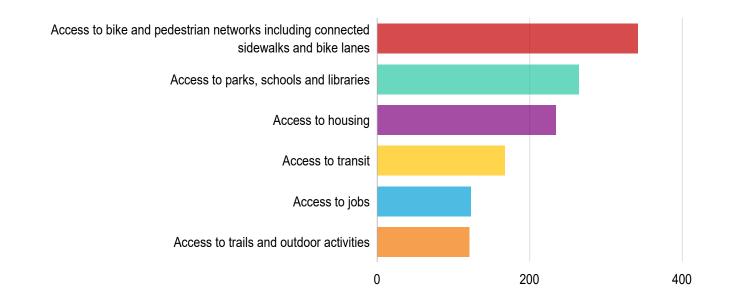
CFA Questionnaire Summer 2023

Question #1



Question #2

o What should be top considerations when locating a CFA near existing amenities?...

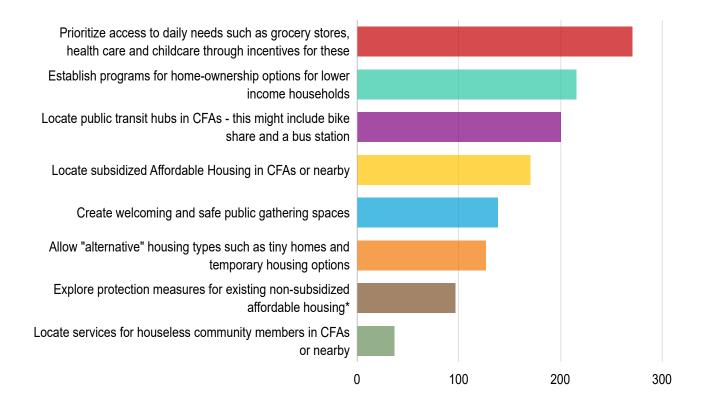


| Answers | Count | Percentage |
|--|-------|------------|
| Access to bike and pedestrian networks including connected s idewalks and bike lanes | 341 | 79.67% |
| Access to parks, schools and libraries | 264 | 61.68% |
| Access to housing | 234 | 54.67% |
| Access to transit | 167 | 39.02% |
| Access to jobs | 122 | 28.5% |
| Access to trails and outdoor activities | 120 | 28.04% |

Answered: 416 Skipped: 12

Question #3

o Which of these equitable strategies should be prioritized? (Choose three)

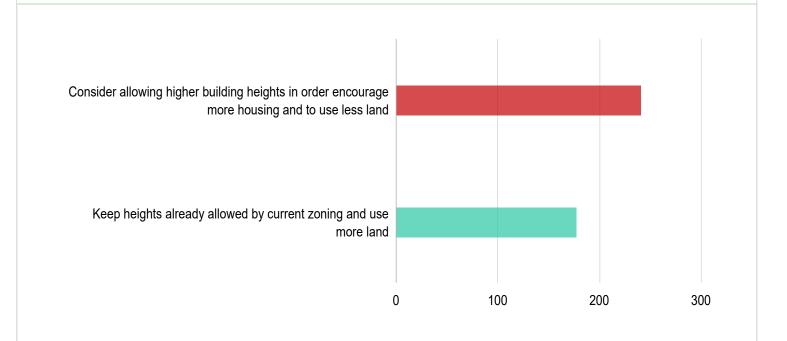


| Answers | Count | Percentage |
|--|-------|------------|
| Prioritize access to daily needs such as grocery stores, health care and childcare through incentives for these businesses | 270 | 63.08% |
| Establish programs for home-ownership options for lower inco me households | 215 | 50.23% |
| Locate public transit hubs in CFAs - this might include bike sh are and a bus station | 200 | 46.73% |
| Locate subsidized Affordable Housing in CFAs or nearby | 170 | 39.72% |
| Create welcoming and safe public gathering spaces | 138 | 32.24% |
| Allow "alternative" housing types such as tiny homes and tem porary housing options | 126 | 29.44% |
| Explore protection measures for existing non-subsidized afford able housing* | 96 | 22.43% |
| Locate services for houseless community members in CFAs or nearby | 36 | 8.41% |

Answered: 417 Skipped: 11

Question #4

o Should the community consider building heights that are higher than wha...

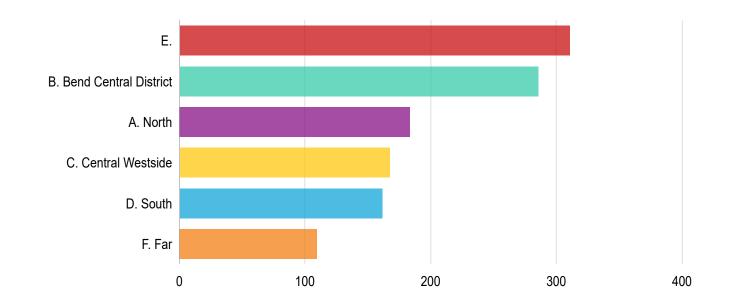


| Answers | Count | Percentage |
|--|-------|------------|
| Consider allowing higher building heights in order encourage more housing and to use less land | 240 | 56.07% |
| Keep heights already allowed by current zoning and use more land | 177 | 41.36% |

Answered: 417 Skipped: 11

Question #5 (Use the map below to answer)

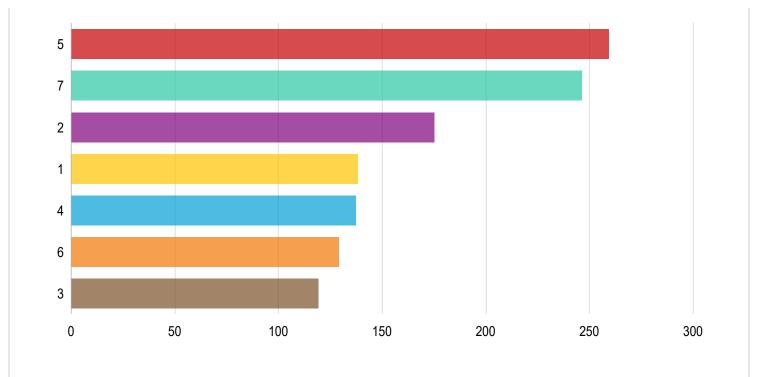
o What three larger areas (A-F) on the map should be prioritized for CFA designation?



| Answers | Count | Percentage |
|--------------------------|-------|------------|
| E. Eastside | 310 | 72.43% |
| B. Bend Central District | 285 | 66.59% |
| A. North | 183 | 42.76% |
| C. Central Westside | 167 | 39.02% |
| D. South | 161 | 37.62% |
| F. Far South | 109 | 25.47% |

Answered: 405 Skipped: 23

o What three smaller areas (1-7) should be considered to add capacity to a CFA area or...



Answered: 401 Skipped: 27

What have we missed? Please share any additional thoughts



Answered: 162 Skipped: 266